

MANDATORY BRIEFING

08:00


Race center, 28 June

Here we go:



Start procedure

Participants starts every 15 seconds (Start by group of 2 may be possible)

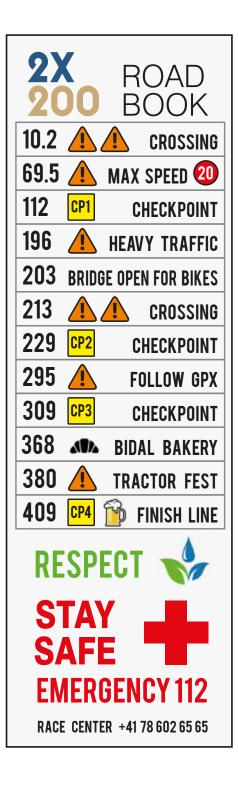


Free order start from 8:30 to 9:15

Road book

Very important informations for your own safety.

Have this road book visible at all times!



28.6 CP0

CHECKPOINT

Particularities at CP0

Collect your checkpoint pass at the antenna of Chasseral.



111.5 CP1

CHECKPOINT

New location for CP1

CP1 is now located 500m further on the village square of Lauperswil.

194



CHECKPOINT

Particularities at CP2

From 7.30 pm on Saturday 28 June and until 5.30 am on Sunday 29 June, departures from CP2 towards CP3 will only be allowed in groups of at least 2 people or free to go on "soft" route.

NODS



MAX SPEED 30



ORVIN



MAX SPEED 200







- CHASSERAL
- GLAUBENBIELEN
- GROSSESCHEIDEGG

39.4



DANGEROUS CROSSING




299/315 DANGEROUS CROSSING



345/361



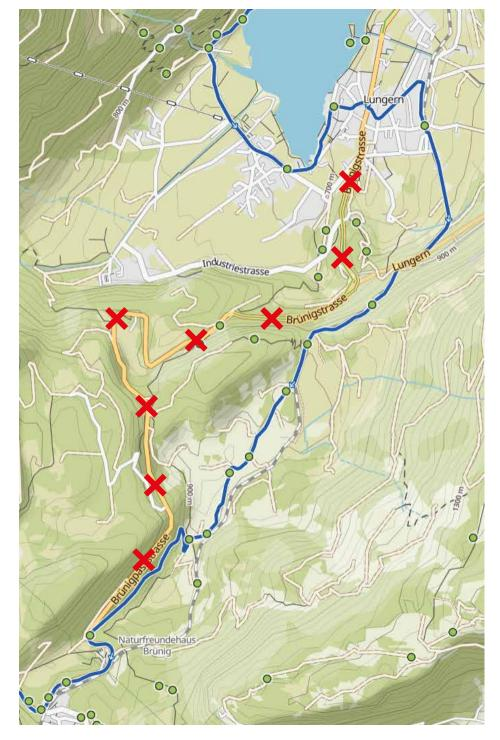
FOLLOW GPX



NO BRUNIG ROUTE

Alternative route








DANGEROUS CROSSING (BRUNIG)



Riding in groups

Participants should not form a group of more than 5 riders, for safety reasons in traffic.

In case of abuse, the race management will take measures.





in the event of abandonment or accident, always inform the race centre +41 78 602 65 65



Many thanks to the staff and volunteers



STAY SAFE

